
# New Auburn Riverway and Greenway Public Meeting # 2



## When: Thursday, May 19, 2016 6:00 pm Where: St. Louis Church 32 Dunn Street, New Auburn



You're invited to the St. Louis Church to see the latest plan for New Auburn's future Greenway and Village Center, based on the ideas from meeting # 1. The update will include information on phasing, project funding and other New Auburn Projects. WE WANT TO SEE YOU THERE!!!

For more information contact Doug Greene at 333-6601 ext. 1156 or <u>dgreene@auburnmaine.gov</u> Or check out the project website at <u>http://www.auburnmaine.gov/pages/government/new-auburn-</u><u>village-center-study-auburn-maine</u>



# NEW AUBURN RIVERWAY AND GREENWAY Implementation and Phasing Presentation



May 19, 2016

COPLON ASSOCIATES Landscape Architecture and Planning 112 Change Sheet, Bar Habos, Marrie C4400 polynomecodemic and 200788 4122



# **Meeting Agenda**

Introductions & Meeting Purpose Project Background and Considerations Presentation of Conceptual Design • Phased Project Development Plans

**Discussion Period** 

# **Meeting Purpose**

- Present the Conceptual
  New Auburn Plans
- Receive Public Feedback

# **Draft Purpose & Need Statement**

**Purpose:** Improve the roadway, utility, pedestrian, and streetscape infrastructure and enhance and connect the public open spaces along the Little Androscoggin River to improve the quality of place, attract investment, increase property values and create a safe, attractive walkable urban village center.

# **Draft Purpose & Need Statement**

**Need:** The existing project area lacks cohesiveness and is in a generally run down state. The streetscape is uninviting and the few remaining developed parcels face away from the river. The open spaces along the river are not connected and do not take advantage of the river's scenic and recreational opportunities.

## **Project Area and Approximate Project Limits**

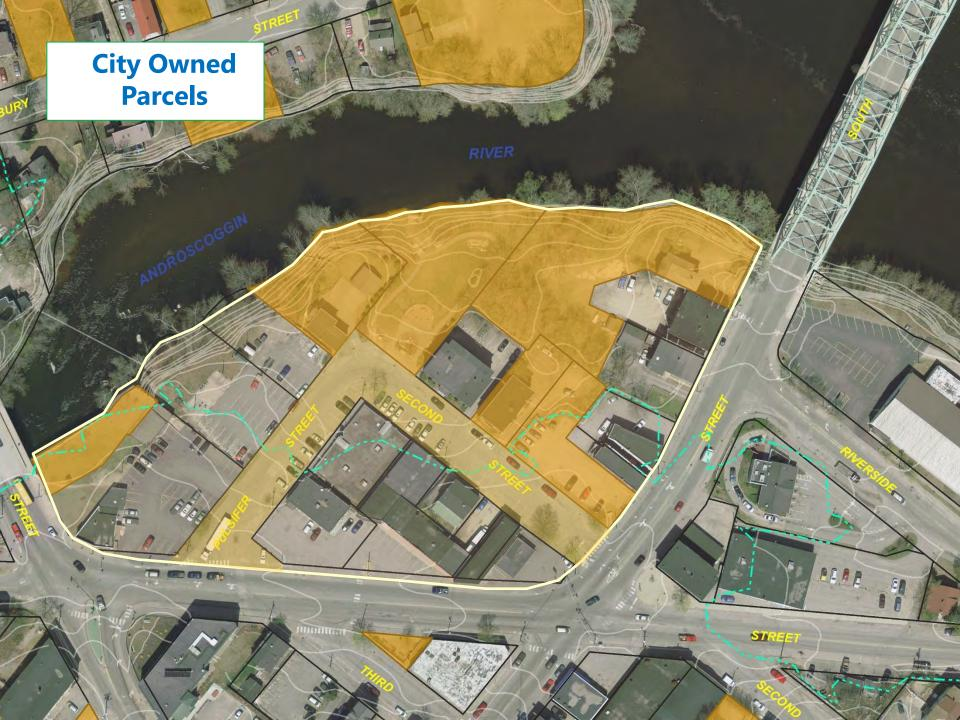
150

75

0

De.

REAR



## New Auburn Village Center Study | 7.28.14





#### Figure 54: Riverway – Existing Conditions


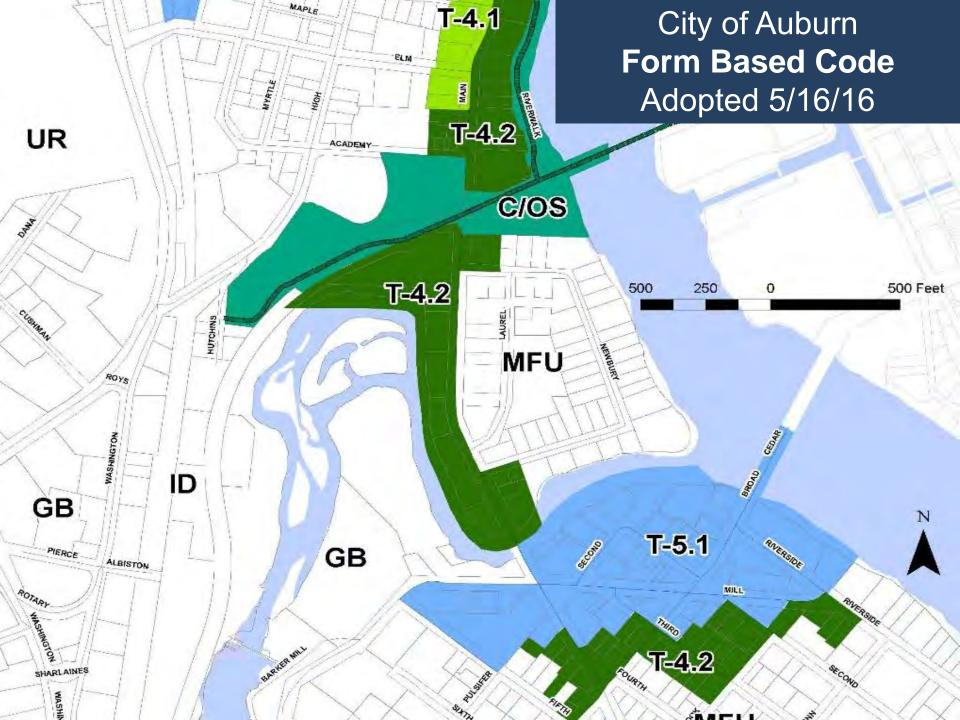


Figure 55: Riverway – Proposed Conditions

New Auburn Village Center Study - 8.15.14

TYLIN INTERNATIONAL engineers / planners / scientists

MRLD Landscape Architecture + Urbanism



## **New Auburn Future Economic Development Potential**

150

225

300

37.5 75

New Auburn Village Center 20 properties 4.64 acres Existing Value- \$3,149,100 Hypothetical Build Out- 12 Buildings Hypothetical Value- \$11,781,000

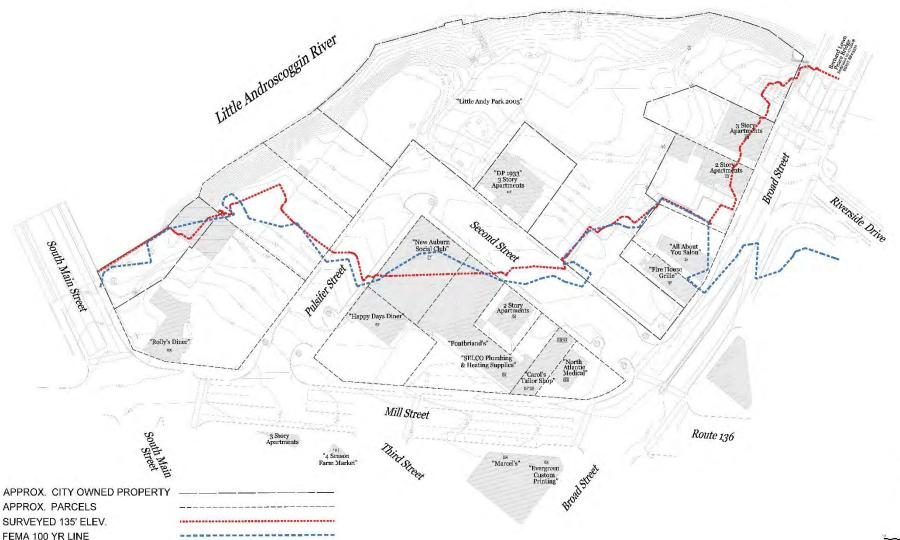
New Auburn Tier 2- 400' from Village Center 47 properties 13.57 acres Existing Value- \$10,918,300 □ \$804,591 value /ac.□ □ \$232,304 value per property □

New Auburn Village Center Plan -Economic Growth Scenario

## **New Auburn Floodplain Considerations**



## **New Auburn Floodplain Considerations**



Androscoggin River

SCALC N COL

# 2016 –

- Build on past studies
- Confirm project vision through public input
- Develop an implementation program
- Confirm conceptual design through public process
- Complete final design(s)
- Provide Cost Estimates
- Complete construction Plans

Implementation / Phasing Plans



**Existing Conditions** 

New Auburn Village Center 1 of 15 Phasing Strategy 5.19.2016





#### Phase 1 Establish Broad St. Access - Acquisitions & Removals

New Auburn Village Center 2 of 15 Phasing Strategy 5.19.2016





#### Phase 1 Establish Broad St. Access - Highlighted

New Auburn Village Center 3 of 15 Phasing Strategy 5.19.2016





#### Phase 1 Establish Broad St. Access - Overall Plan

New Auburn Village Center 4 of 15 Phasing Strategy 5.19.2016





#### Phase 2 Construction of Greenway & Adjacent Riverway Segment - Acquisitions & Removals

New Auburn Village Center 5 of 15 Phasing Strategy 5.19.2016





Phase 2 Construction of Greenway & Adjacent Riverway Segment - Highlighted

New Auburn Village Center 6 of 15 Phasing Strategy 5.19.2016







Phasing Strategy 5.19.2016





Phase 2 Construction of Greenway & Adjacent Riverway Segment - Overall Plan

New Auburn Village Center 9 of 15 Phasing Strategy 5.19.2016





Phase 3 Residential + Commercial Construction - Acquisitions & Removals

New Auburn Village Center 10 of 15 Phasing Strategy 5.19.2016





#### Phase 3 Residential + Commercial Construction - Highlighted

New Auburn Village Center 11 of 15 Phasing Strategy 5.19.2016

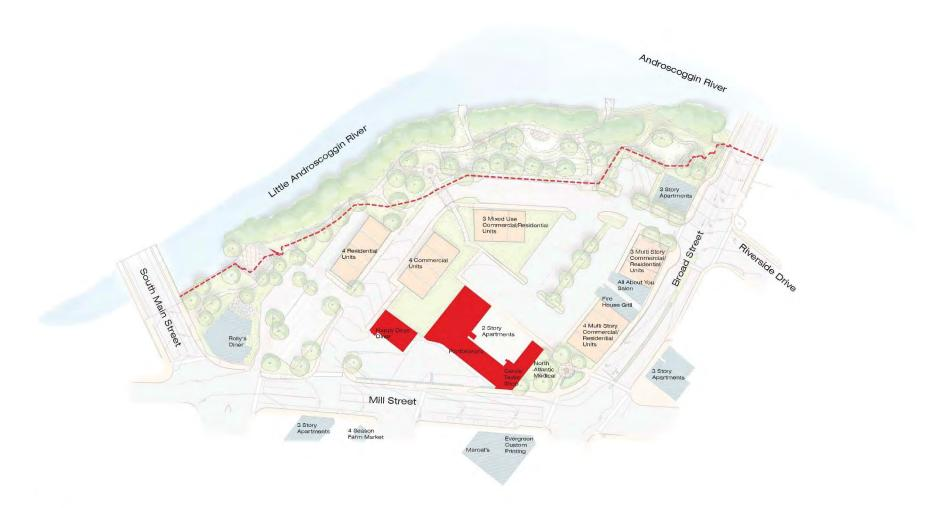




#### Phase 3 Residential + Commercial Construction - Overall Plan

New Auburn Village Center 12 of 15 Phasing Strategy 5.19.2016





#### Phase 4 **Completed Master Plan - Acquisitions & Removals**

New Auburn Village Center Phasing Strategy 5.19.2016

13 of 15





Phase 4 Completed Master Plan - Highlighted

New Auburn Village Center 14 of 15 Phasing Strategy 5.19.2016

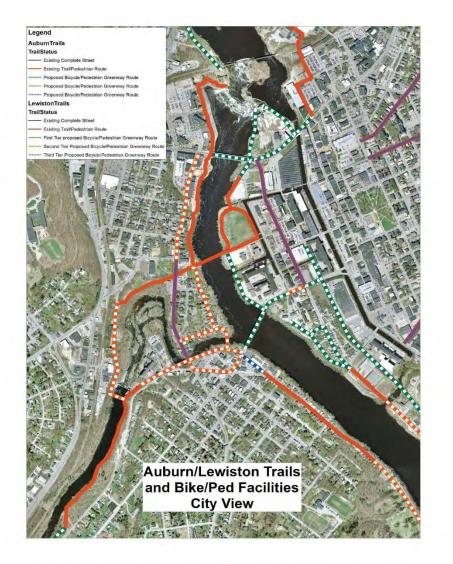




#### Phase 4 Completed Master Plan - Overall Plan

New Auburn Village Center 15 of 15 Phasing Strategy 5.19.2016





Legend AuburnTrails TrailStatus - Existing Complete Stre Existing Trail/Pedestrian Rou Proposed Bicycle/Pedestrian Greenway Route Proposed Bicycle/Pedestrian Greenway Route Proposed Bicycle/Pedestrian Greenway Route LewistonTrails TrailStatus - Existing Complete Stree Existing Trail/Pedestrian Rout · First Tier cond Tier Proposed Bicycle/Pedestrian Greenway ASSERTION OF Annun Manna Mart -----Sugaran CHILDREN BY Financian 1000 million Auburn/Lewiston Trails and Bike/Ped Facilities Summer and and and and **Regional View** 

Local and Regional Trail System - Proposed

New Auburn Village Center **Phasing Strategy** 5.19,2016



# **Please Share Your Thoughts with Us**





COPLON ASSOCIATES Landscape Architecture and Planning 1/2 College Smell, Bor Habor, Marine 04609 collemancolmes com 207/288.472

### New Auburn Village Center Plan- Public Meeting # 2 May 19, 2016

### Inter-Connected-

- Walkability? is it really?
- Litter/Dog Waste
- Code enforcement
- Traffic
- Lighting!
- Parking If lighting was better parking would be more accessible

### **IMMEDIATE PROBLEMS!!**

- Sidewalks
- Rollerdome

### MARKETING

- Lown Perse Bridge
- Nice Design

### Flood Plain-Impact? Down stream?

- Must be permitted
- K. Shaw's Email
- Elderly-Kids
- Other areas of N. Auburn
- Mill Street to the south
- No lines from 2<sup>nd</sup> Street into Mill

### Trash Clean-Up

- Wider sidewalks
- River cleanup
- Timing of pedestrian crossing
- Halloween celebration exemplifies the traffic problem Children in Danger
- Laundry mat near Rolly's, Rollerdome
- Coordinate with Lewiston

### **Police Enforcement**

- Check on plans for bridge repairs
- Get landlords to clean up

### <u>Trash</u>

• Trash-cigarette

NA Social Club – Certification